

# MOUNTAIN DRIVE PARK MASTERPLAN

WEDNESDAY, JANUARY 20, 2021

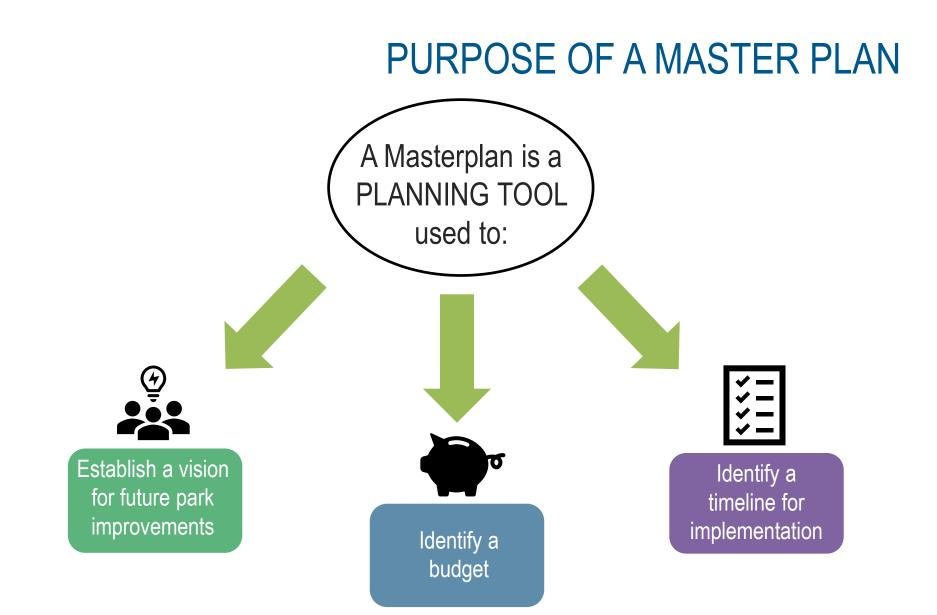
PUBLIC WORKS ENVIRONMENTAL SERVICES

Image credit: https://urbanicity.com/hamilton/place/mountain-drive-park/

### TABLE OF CONTENTS

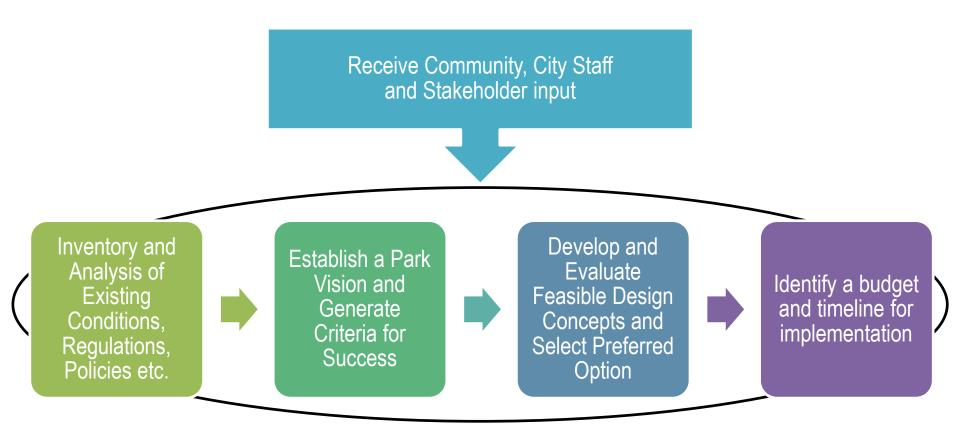
- 1) Masterplan process
- 2) Site Context boundary and features
- 3) Constraints and Considerations
- 4) Project Timeline
- 5) Next Steps





Hamilton

### COMPONENTS OF A MASTER PLAN





### MASTER PLAN EXAMPLE



#### **Proposed Park Improvements**

#### **General Enhancements**

- Improved paving
- New lighting strategy
- · New furnishings (benches, bins, etc.)
- New interpretive/ way-finding signage
- Repair masonry walls, railings and steps
- · Update servicing as needed

#### Mobility

- Multi-use path w/ cycling infrastructure
- Improvements to the Concession St. & Jolley Cut intersections
- New barrier free pedestrian pathways
- Improve sense of arrival for Bruce Trail

- New food truck access
- 6 Relocate east parking lot
- Replace west parking lot with on-street
- parking
- 8 Decommission lower pathway

#### Gardens & Open Space

- Rejuvenate existing gardens and plantings
- New gardens associated with new pathways
- Plant street trees along Concession St.
  - Tree succession plan
- Invasive plant species management

- Amphitheatre seating
- Flat lawn (potential festival area)
- O Expand existing west tree grove
  - Native gardens replace lawn on steep slopes
- Maintain memorial daffodil garden
- Replace/ relocate annual gardens
- Cluster of deciduous trees in traffic median

#### Structures

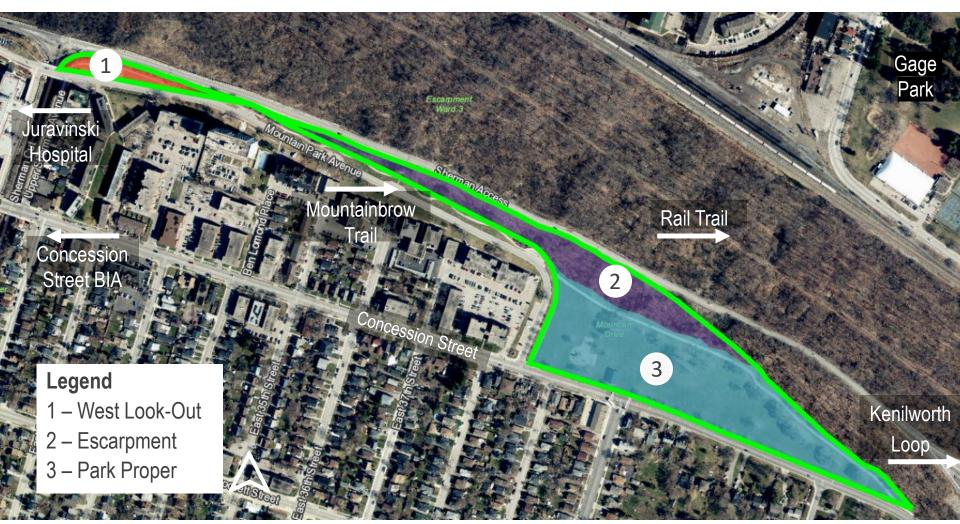
- Bridge connection over Jolley Cut
- Park sign
- O New facility building (maintenance and

- Existing pavilion to be relocated
   A
   A
   A
   A
   A
   A
   A
   A
   A
   A
   A
   A
   A
   A
   A
   A
   A
   A
   A
   A
   A
   A
   A
   A
   A
   A
   A
   A
   A
   A
   A
   A
   A
   A
   A
   A
   A
   A
   A
   A
   A
   A
   A
   A
   A
   A
   A
   A
   A
   A
   A
   A
   A
   A
   A
   A
   A
   A
   A
   A
   A
   A
   A
   A
   A
   A
   A
   A
   A
   A
   A
   A
   A
   A
   A
   A
   A
   A
   A
   A
   A
   A
   A
   A
   A
   A
   A
   A
   A
   A
   A
   A
   A
   A
   A
   A
   A
   A
   A
   A
   A
   A
   A
   A
   A
   A
   A
   A
   A
   A
   A
   A
   A
   A
   A
   A
   A
   A
   A
   A
   A
   A
   A
   A
   A
   A
   A
   A
   A
   A
   A
   A
   A
   A
   A
   A
   A
   A
   A
   A
   A
   A
   A
   A
   A
   A
   A
   A
   A
   A
   A
   A
   A
   A
   A
   A
   A
   A
   A
   A
   A
   A
   A
   A
   A
   A
   A
   A
   A
   A
   A
   A
   A
   A
   A
   A
   A
   A
   A
   A
   A
   A
   A
   A
   A
   A
   A
   A
   A
   A
   A
   A
   A
   A
   A
   A
   A
   A
   A
   A
   A
   A
   A
   A
   A
   A
   A
   A
   A
   A
   A
   A
   A
   A
   A
   A
   A
   A
   A
   A
   A
   A
   A
   A
   A
   A
   A
   A
   A
   A
   A
   A
   A
   A
   A
   A
   A
   A
   A
   A
   A
   A
   A
   A
   A
   A
   A
   A
   A
   A
   A
   A
   A
   A
   A
   A
   A
   A
   A
   A
   A
   A
   A
   A
   A
   A
   A
   A
   A
   A
   A
   A
   A
   A
   A
   A
   A
   A
   A
   A
   A
   A
   A
   A
   A
   A
   A
   A
   A
   A
   A
   A
   A
   A
   A
   A
   A
   A
   A
   A
   A
   A
   A
   A
   A
   A
   A
   A
   A
   A
   A
   A
   A
   A
   A
   A
   A
   A
   A
   A
   A
   A
   A
   A
   A
   A
   A
   A
   A
   A
   A
   A
   A
   A
- New observation deck with amenities
- Output Play moments throughout park
  - Public art opportunities





### PARK BOUNDARY + CONTEXT





## PARK FEATURES

#### 1 – West Look-Out

- Views to the City
- Asphalt pathway/ link
- Parking, including accessible
- Park Signage
- Horticultural Displays (donated) with Recognition Signage
- Fencing and Masonry Columns
- Tree planting
- Informal Seating

#### 2 - Escarpment

- Cliff faces
- Significant Woodlands

#### 3 – Park Proper

- Views to the City
- Asphalt pathway/ link
- Seating
- Playground structure and swings
- Open lawn
- Washroom building with covered outdoor overhang
- Spot lighting and utilities
- Mature trees
- Park signage
- Low masonry wall, chain link fence
- Interpretive signage

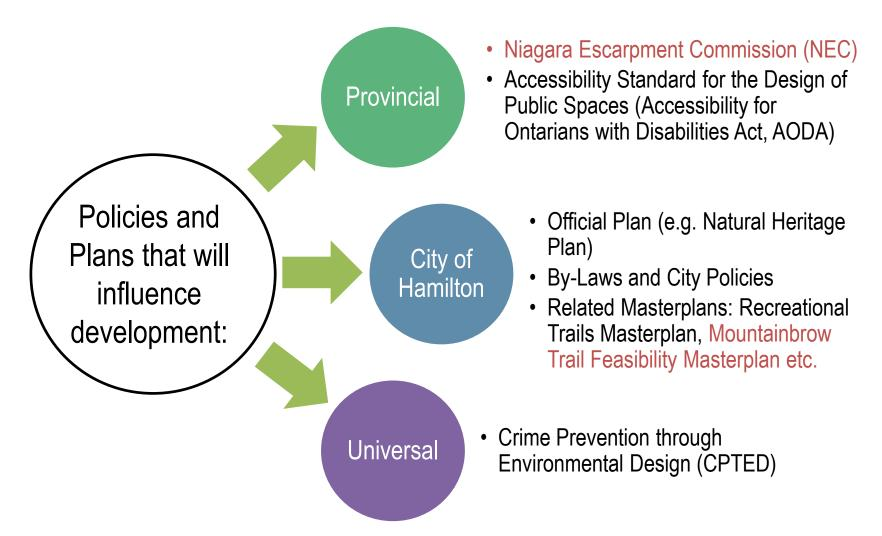


#### AS SEEN THROUGH THE COMMUNITY





## **CONSTRAINTS + CONSIDERATIONS**





### NIAGARA ESCARPMENT PLAN





## PROJECT TIMELINE + NEXT STEPS

	Masterplan Report Timeline	
	Task Force Committee Start-Up and Stakeholder Engagement	January 2021
	Inventory and Analysis including studies (geotechnical, CPTED review)	February – March 2021
	Stakeholder Engagement	February – July 2021
	Establish Project Vision, Priorities and Development Options	April – June 2021
	Evaluate Development Options and Select Preferred Option (share with Facilities)	June 2021
	Prepare Masterplan Report	July – October 2021
	Finalize Masterplan Report and make available to the Public	December 2021





# THANK YOU

Image credit: https://urbanicity.com/hamilton/place/mountain-drive-park/