Feasibility Plan: Stone Church Rd (Arbour Rd to Upper Red Hill Valley Pkwy)

Hamilton

Project Details

Project Boundary: Arbour Rd to Upper Red Hill Funding Source: Stone Church MUP

Phase: Design (2022 Install) Project Length: 700 m

Ward 6,9

Key Map



Description

Implement a 3.0m asphalt multi-use path (MUP) on the south side behind the curb and add painted buffer to existing bicycle lanes, between Arbour Rd and Upper Red Hill Valley Pkwy. Include 4 crossrides at 3 existing/planned signals; Arbour Rd (west and south legs), Pritchard Rd, and Upper Redhill Valley Pkwy.

Precedent Images and Visualizations



Cootes Dr, Dundas Multi-use path



Stone Church Rd, Hamilton Multi-use path (west of Arbour Rd)



Potential Impacts

HSR Route/Area	Impacts
21 – Upper Kenilworth	No impact (no transit stops within project limits)
22 – Upper Ottawa	No impact (no transit stops within project limits)
43 – Stone Church	Bench modifications expected with MUP

Parking Review

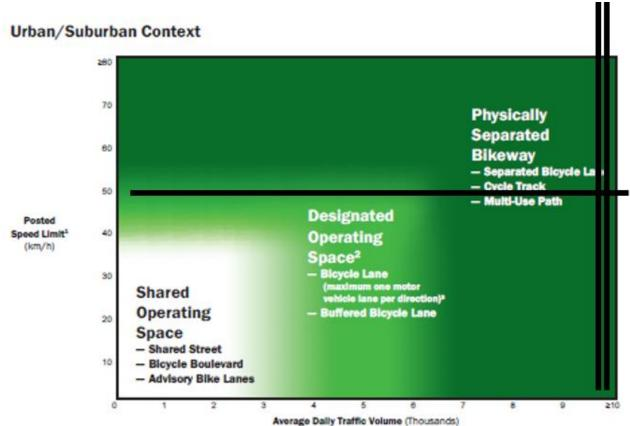
No on-street parking along corridor.

Rationale

Stone Church Rd is a contiguous cycling route that runs east-west from Ancaster to Stoney Creek. By upgrading the existing bicycle lanes to include a buffer, it will encourage more cycling on Stone Church Rd as well as increase user comfort. Additionally, a multi-use path on the south side will provide a higher-order connection between the existing multi-use path west of Arbour Rd and the multi-use path on Upper Red Hill Pkwy.

According to the cycling facilities nomograph (OTM Book 18) and the complete streets audit tool, this arterial road should have a designated cycling operating space with a buffer from auto traffic, which will be marked by paint. The MUP is also included for continuity of the MUPs westerly & easterly of study area.

Cycling Facilities Nomograph Alignment (OTM Book 18)



Stone Church ADT

West of Pritchard: 13,125 (2019) East of Pritchard: 18,980 (2019) Feasibility Plan: Stone Church Rd (Arbour Rd to Upper Red Hill Valley Pkwy)



Strategic Alignment

Capital Plan

There are no plans for any roadworks along this segment.

Transportation Master Plan

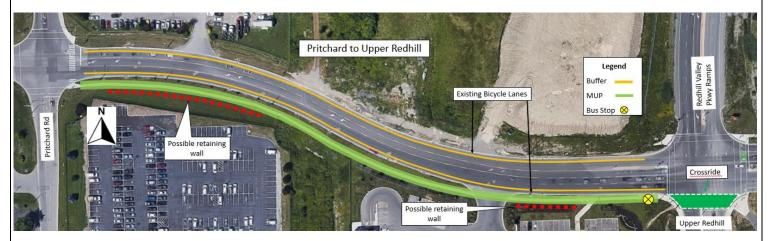
Action 15 - As part of the implementation of the cycling network, undertake an evaluation of alternatives in order to select routes which maximize safety for cyclists and promote continuity of the network across the City.

Sustainable Mobility KPI's and Cycling Master Plan

Increase kilometers of cycling infrastructure Facilitate Pandemic Response through active transportation

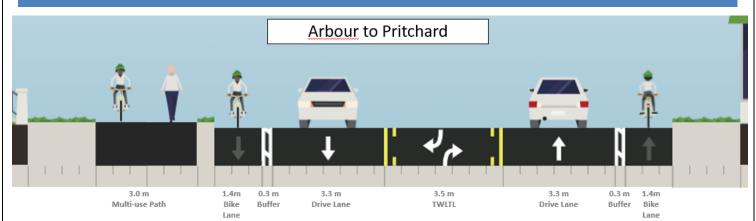
Detailed Maps



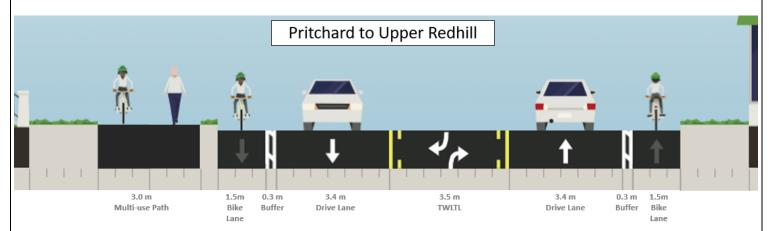




Cross Section Details



3.0m MUP on south side Add buffer to existing bicycle lanes



3.0m MUP on south side Add buffer to existing bicycle lanes

Project Contacts

Project Feasibility and Outreach

Daryl Bender, Project Manager: daryl.bender@hamilton.ca

Project Design and Implementation

Mushfigur Rahmen, Senior Project Manager: mushfigur.rahmen@hamilton.ca